

City of Chicago



O2023-2092

Office of the City Clerk

Document Tracking Sheet

Meeting Date: 5/24/2023

Sponsor(s): Lee (11)

Type: Ordinance

Opening of public street(s) within area bounded by W. 38th St, between S. May St. and S. Morgan St. Title:

Committee on Transportation and Public Way **Committee(s) Assignment:**

12ang

PUBLIC STREET OPENING

WHEREAS, the City of Chicago ("City") is a home rule unit of local government pursuant to Article VII, Section 6 (a) of the 1970 constitution of the State of Illinois and, as such, may exercise any power and perform any function pertaining to its government and affairs; and

WHEREAS, the City can enhance public access by opening new rights of way or widening existing rights of way; and

WHEREAS, the City seeks to widen to standard width W. 38th Street by opening the northern half of the street between approximately S. May Street and S. Morgan Street; now, therefore.

BE IT ORDAINED BY THE CITY COUNCIL OF THE CITY OF CHICAGO:

SECTION 1. The opening of public right of way described as:

THAT PART OF W. 38TH STREET, AN EAST-WEST 33 FOOT WIDE STRIP OF LAND BEING THE SOUTH 33 FEET OF THE NORTH HALF OF THE SOUTH HALF OF THE WEST HALF OF THE SOUTHEAST QUARTER OF SECTION 32, TOWNSHIP 39 NORTH, RANGE 14, EAST OF THE THIRD PRINCIPLE MERIDIAN; LYING EAST OF AND ADJOINING THE EAST LINE OF S. MAY STREET 33 FOOT WIDE RIGHT OF WAY PROJECTED SOUTH; AND LYING WEST OF AND ADJOINING THE WEST RIGHT OF WAY OF S. MORGAN STREET; SAID EAST-WEST 33 FOOT WIDE STRIP OF LAND AS DEPICTED IN DEED OF DEDICATION DOCUMENT NUMBERS #94789551, #94789552 AND # 94789553, RECORDED ON SEPTEMBER 09, 1994; ALL IN COOK COUNTY, ILLINOIS, SAID ABOVE DESCRIBED PARCELS CONTAINING A TOTAL AREA OF 31,583 SQUARE FEET, OR 0.725 ACRES, MORE OR LESS, as shaded and legally described by the words "HEREBY OPENED" on the plat hereto attached as EXHIBIT A, which plat for greater certainty, is hereby made a part of this ordinance, be and the same is hereby opened to public vehicular traffic as the same is intended for public use and the public interest will be subserved by such opening.

SECTION 2. The opening to vehicular traffic herein provided for is made upon the express condition that within one hundred eighty (180) days after the passage of this ordinance, the Chicago Department of Transportation shall file or cause to be filed for record in the Office of the Cook County Clerk, Recordings Division, a certified copy of this ordinance, together with the full-sized corresponding plat as approved by the Chicago Department of Transportation's Superintendent of Maps and Plats.

SECTION 3. This ordinance shall take effect and be in force from and after its passage and publication. The opening shall take effect upon the recording of the published ordinance and approved plat.

Opening Approved:

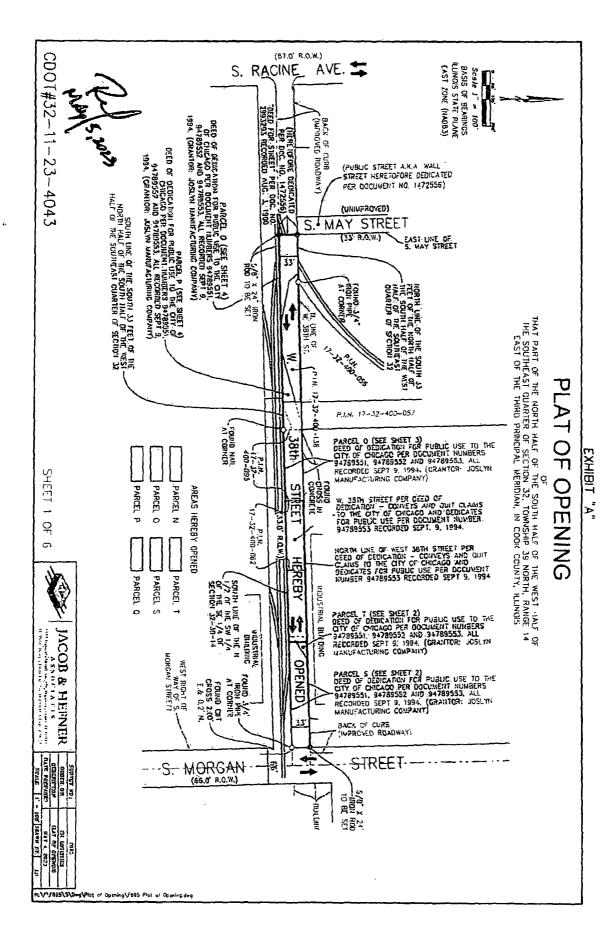
Commissioner

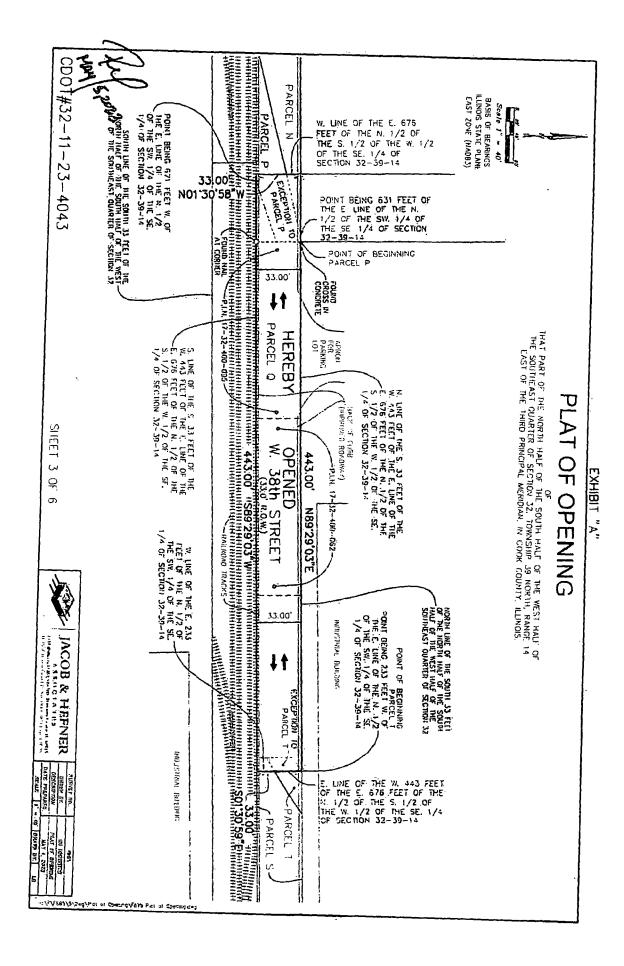
Department of Transportation

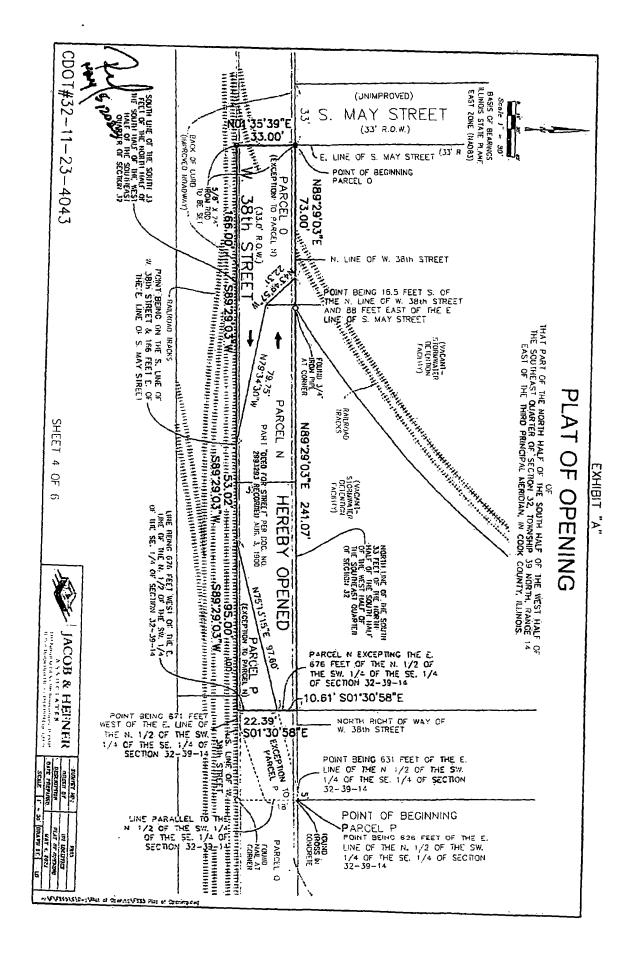
Introduced By:

Honorable Nicole Lee Alderman, 11th Ward

CDOT file: 32-11-23-4043







PLAT OF OPENING

THAT PART OF THE NORTH HALF OF THE SOUTH HALF OF THE WEST HALF OF THE SOUTH HALF OF THE WEST HALF OF THE SOUTH HALF OF THE WEST HALF OF THE SOUTH HALF OF THE THIRD PRINCIPAL MERIDIAN, IN COOK COUNTY, ILLINOIS.

DEPARTMENT OF PLANNING AND DEVELOPMENT CERTIFICATE

COUNTY OF COOK) STATE OF ILLINOIS)) ss

COMMISSIONNER OF THE DEPARTMENT OF TRANSPORTATION OF THE CITY OF CHICAGO. A MUNICIPAL CORPORATION OF LILINOIS: METERY CERTIFIES THAT IT IS THE OWNER OF THE PROPERTY DESCRIBED HEREON AND AS SUCH OWNER HAS CAUSED SATE PROPERTY TO BE SURVEYED FOR THE PURPOSE OF OPENING FOR PUBLIC STREET(S)/ALLEY(S) AS SHOWN AND DEPICTED ON PLAT HEREON IN WITNESS THEREOF SAID CITY OF CHICAGO, A MUNICIPAL CORPORATION OF ILLINOIS, HAS CAUSED THIS CERTIFICATE TO BE SIGNED BY ITS DULY AUTHORIZED MANAGING MEMBER ON IT'S BEHALF

DAY OF _A.D. 2023

LEGAL DESCRIPTION

HIAT PART OF M. JBTH STREET, AN EAST-WEST 33-FOOT WIDE STRIP OF LAND BEING THE SOUTH 33-FEET OF THE WORTH HALF OF THE SOUTH HALF OF THE WEST HALF OF THE SOUTH HALF OF THE SOUTH HALF OF THE SOUTH HALF OF THE WEST HALF OF THE SOUTH HALF OF THE WEST HALF OF THE RANGE 14, EAST OF THE THIRD PRINCIPLE MERIDIAN, LYNG EAST OF AND ADJOINING THE EAST LINE OF SUTH, AND LYNG WEST OF AND ADJOINING THE WEST RIGHT OF WAY OF S. MADRIAN STREET 33-FOOT WIDE STRIP OF LAND AS DEPICTED IN-OTED, OF DEDICATION DUCLIMENT HAUBERS \$63-789551, \$94793552 AND \$94798553, RECORDED ON SEPTEMBER OS, 1994; ALL IN COOK COUNTY, ILLNOIS, SAID ABOVE DESCRIBED PARCELS CONTAINING A TOTAL AREA OF 31-583 SOUARE FEET, OR 0.725 ACRES, MORE OR LESS.

COMMISSIONER, DEPARTMENT OF PLANNING AND DEVELOPMENT.

CDOT#32-11-23-4043

SHEET 5 읶 σ

JACOB & HEFNER

ORDER IN: OASERPTION: OASERPTION:

* VV233/512-qVPct of StrongV855 Flot of Spenness

CDOT#32-(xxx.xx') 1444 1444-144+14441 RAILROAD TRACK ****** ******* ********* XXX.XX EGEND CHICAGO DEPARTMENT OF RECORD DIMENSION TRAFFIC FLOW DIRECTION WEASURED DIMENSION SET 5/8" X 24' IRON ROD WITH CAP AT CORNER FOUND CROSS IN CONCRETE FOUND IRON ROD OR IRON PIPE TRANSPORTATION 23-4043 EASEMENT LINE HEREBY OPENED TAX PARCEL (PIN) LINE BOUNDARY LINE SECTION/CUARTER SECTION LINE THAT PART OF THE NORTH HALF OF THE SOUTH HALF OF THE WEST HALF OF THE SOUTHEAST QUARTER OF SECTION 32, TOWNSHIP 39 NORTH, RANGE 14 EAST OF THE THIRD PRINCIPAL MERIDIAN. IN COOK COUNTY, ILLINOIS. GREENBERG TRAURIG, LLP 77 WEST 11. 40.4. WACKER DRIVE SUITE 3100 CHICAGO, IL 60601 I.D.I. LOGISTICS 9500 W. BRYN MAWR AVENUE SUITE 140 ROSEMONT, IL 50018 PREPARED FOR: SURVEYOR'S NOTES: ڪ 2) DATE OF COMPLETION OF FIELD WORK 1) BASIS OF BEARINGS IS ILLINOIS STATE PLANE 3) NO DIMENSIONS SHOULD BE ASSUMED BY THE HERION DESCRIBED LAND AND ADJUNNING LANDS ARE SITUATED WITHIN THE CORPORATE LIMITS OF THE CITY OF CHICAGO, ILLINOIS. AND IS ZONED "PLANNED MANUFACTURING" NOVEMBER 14, 2020, EAST ZONE (NADES). PER THE CITY OF CHICAGO ZONING AND LAND USE MAP AS OF MARCH 17, 2021. SCALF MEASUREMENTS UPON THE PLAT. COOK COUNTY PLAT OF OPENING SHEET 6 OF σ I HERLBY CERTIFY THAT, AT THE REQUEST OF THE OWNER, I HAVE PREPARED THIS PLAT FOR THE PURPOSE OF OPENING LAND FOR A PUBLIC SITEL, DIMENSIONS ARE GIVEN IN TEET AND DECEMALS OF A FOOT. THIS PROFESSIONAL SERVICE CONFORMS TO THE CURRENT ILLINOIS MINIMUM STANDARDS FOR A BICUNDARY SURVEY, I HEREBY AUTHORIZE THE OWNER OR THEIR AGENT TO FILE THIS PLAT OF OPENING FOR PUBLIC STREET WITH THE COOK COUNTY RECORDER'S OFFICE. STATE OF ILLINOIS GIVEN UNDER MY HAND AND SEAL THIS 4TH DAY OF WAY, A.D. 2723 SURVEYOR'S CERTIFICATE COUNTY OF BUPAGE) THE CHAIN CANAL STATE OF THE CHAIN STATE OF THE CHAIN JACOB & HIFTNER ASSACIATES TUBBLE DESCRIPTION OF THE PROPERTY CHICAGO DEPARTMENT .) SS OF FINANCE JACOB & HEFNER ASSOCIATES, INC. ILLINOIS PROFESSIONAL LAND SURVEYOR NO. 35-003543 MY LICENSE EXPIRES NOVEMBER 30, 2024 CARL J. COCK AFFECTED P.I.N.s 17-32-400-062 17-32-400-138 17-32-400-095 DATE PROPERTY OF THE PROPERTY